

Airborne Multi-wavelength High Spectral Resolution Lidar Observations and Applications from TCAP

Chris Hostetler¹, <u>Richard Ferrare</u>¹, John Hair¹, Anthony Cook¹, David Harper¹, Terry Mack², Rich Hare¹, Craig Cleckner¹, Ray Rogers¹, Detlef Müller³, Eduard Chemyakin⁴, Sharon Burton¹, Amy Jo Scarino³, Michael D. Obland¹, Duli Chand⁵, Jason Tomlinson⁵, Brian Cairns⁶, Phil Russell⁷, Jens Redemann⁷, Yohei Shinozuka⁸, Beat Schmid⁵, Jerome Fast⁵, Larry Berg⁵, Connor Flynn⁵

¹NASA Langley Research Center, Hampton, VA, USA ²Lockheed-Martin, NASA LaRC ³Science Systems and Applications, Inc., NASA LaRC ⁴Oak Ridge Associated Universities, NASA LaRC ⁵Pacific Northwest National Laboratory ⁶NASA Goddard Institute for Space Studies ⁷NASA Ames Research Center ⁸Bay Area Environmental Research Institute, NASA ARC

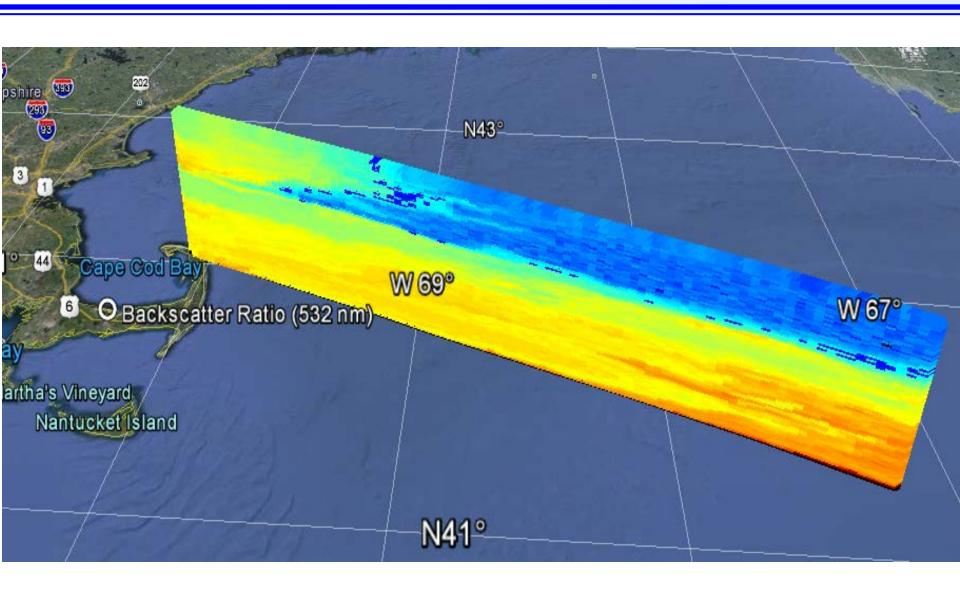
Summary



- HSRL-2 products are available from the TCAP ftp archive site
- These products include:
 - Quick look images of many parameters and flight track
 - Google Earth (kmz) files showing aerosol backscatter ratio and flight path color-coded by AOT
 - Data files in hdf5 format
- Data files include:
 - Aerosol backscatter, extinction, depolarization, AOD (532 nm)
 - Aerosol backscatter, depolarization (1064 nm)
 - Flight parameters (lat, lon, time, etc.)
- Have produced preliminary retrievals of aerosol optical and microphysical characteristics
 - Not archived but available from LaRC upon request
 - Currently working with G-1 data to assess retrievals
 - Seek additional results for further assessments
- Currently working on producing ML heights

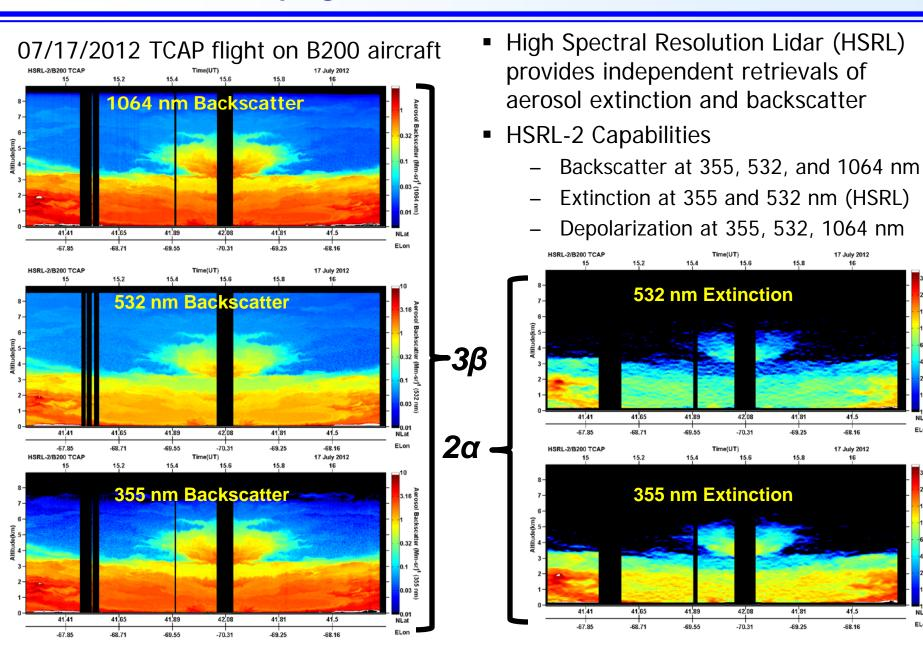
532-nm Aerosol Scattering Ratio from 17 July 2012





Airborne multi-wavelength " $3\beta+2\alpha$ " HSRL measurements from the TCAP field campaign

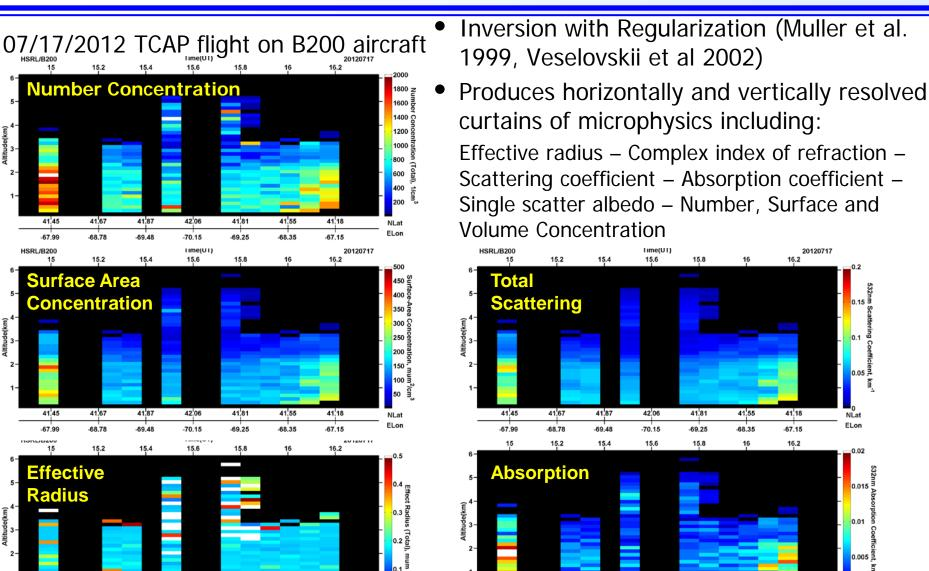




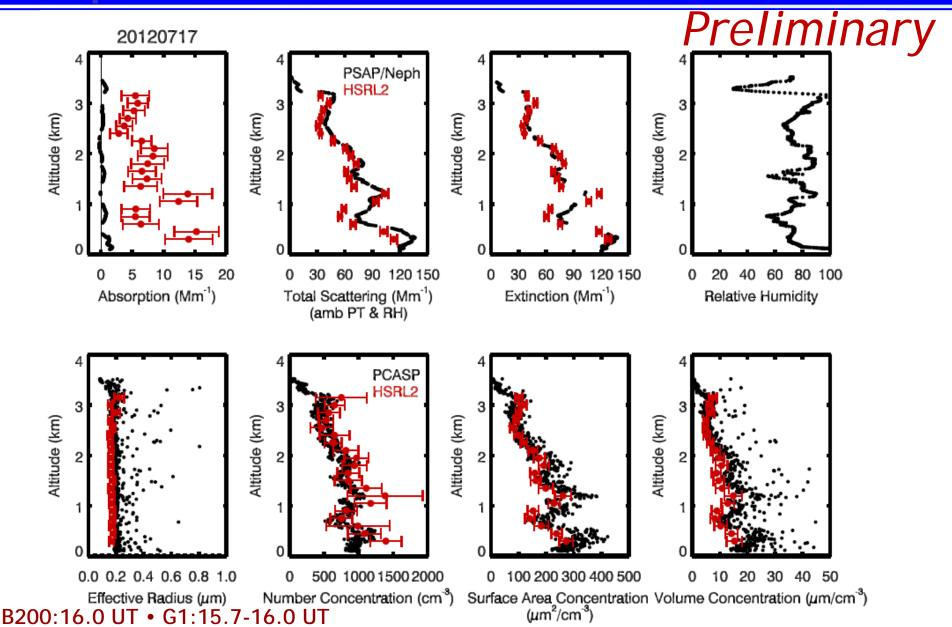
HSRL-2 "3β+2a" Microphysical Retrieval



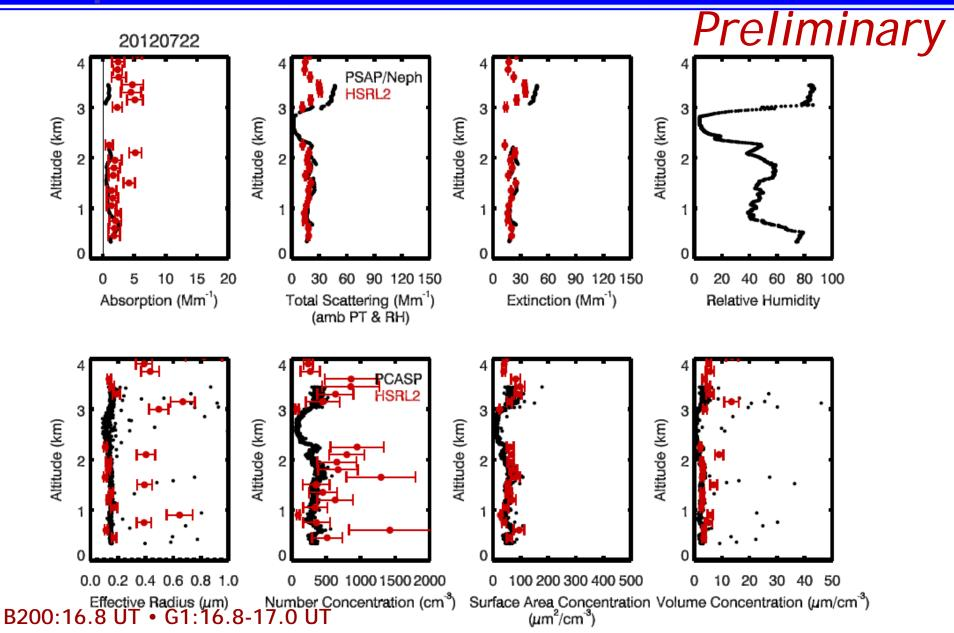
-67.15





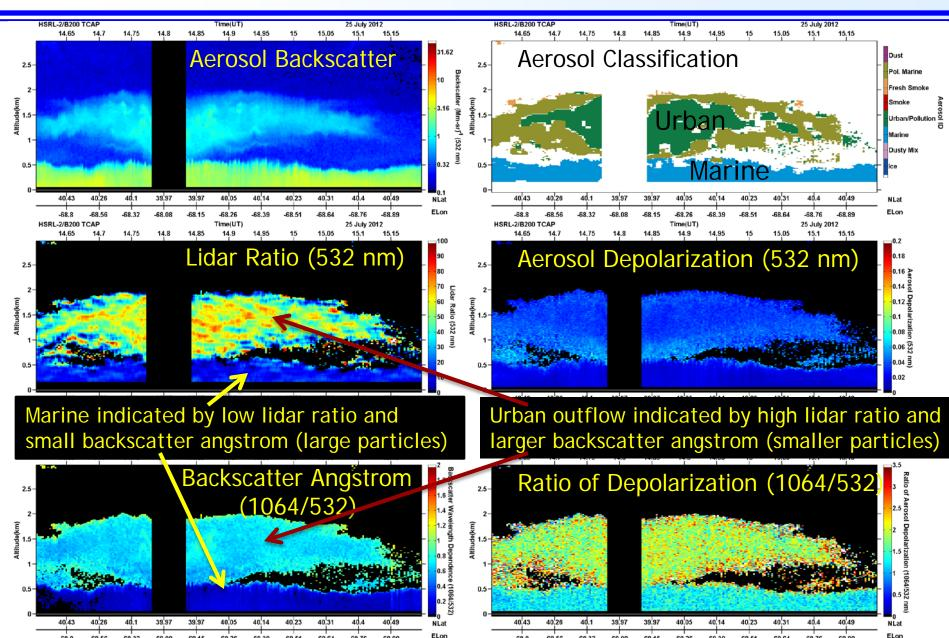






HSRL-2 Aerosol Classification 7/25

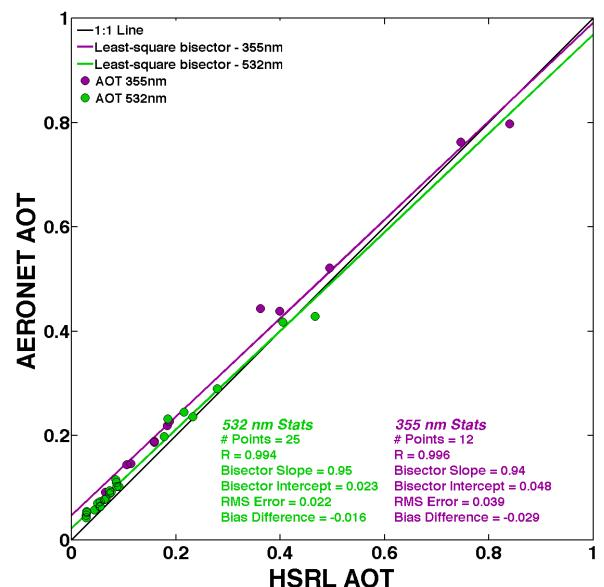






HSRL and **AERONET AOD** Comparison

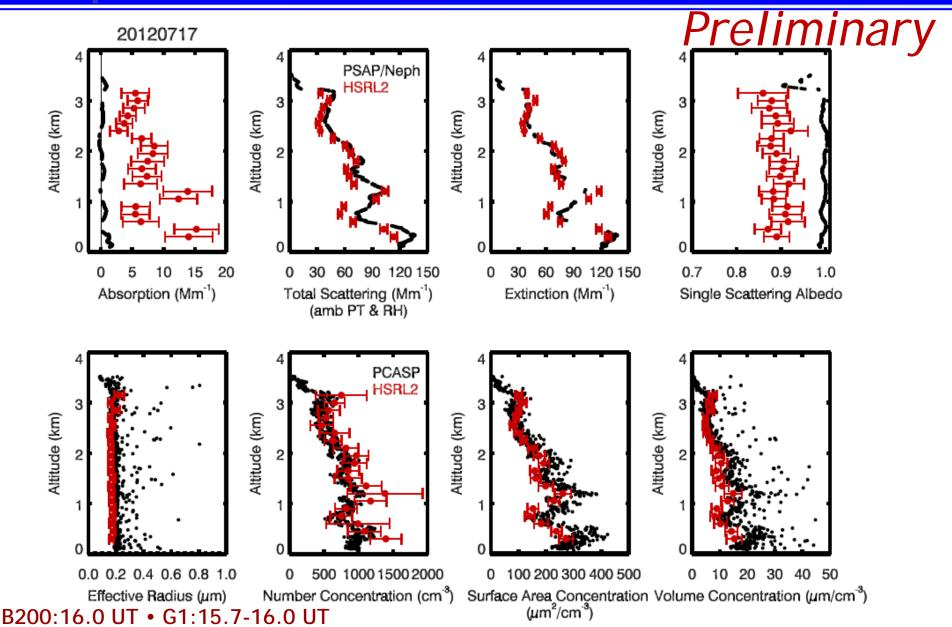




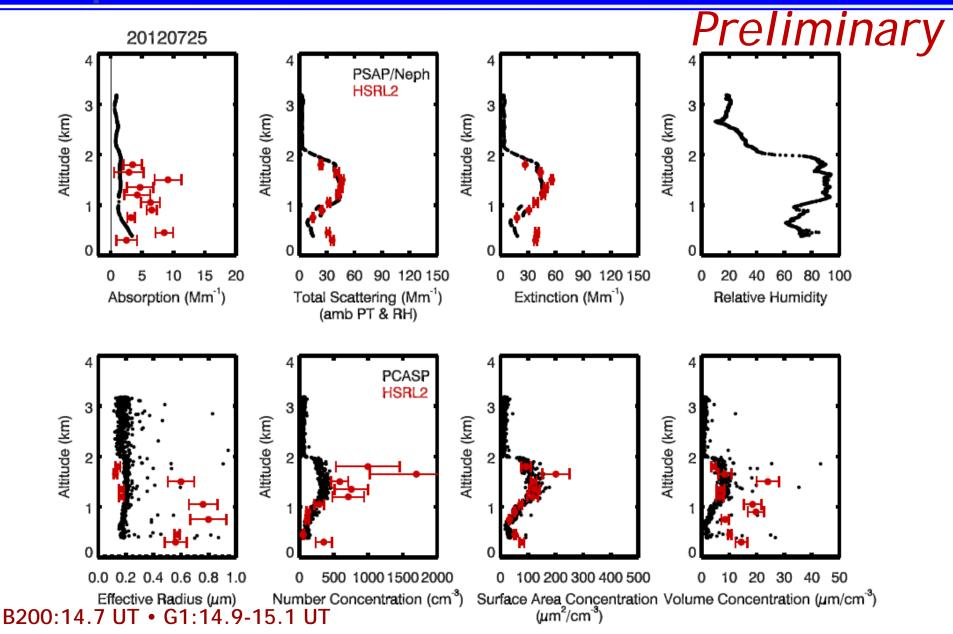
- Data points from when HSRL was within 15 km/30 min of the AERONET sites
- AERONET is Level 1.5 Data
- Bias Diff is HSRL-AERONET

Distance	15km / 30min	
Wavelength	355	532
# Points	12	25
R	0.996	0.994
Intercept	0.048	0.023
Slope	0.94	0.95
RMS Error	0.039	0.022
Bias Diff	-0.029	-0.016











TCAP 4STAR Vertical Profiles

The 4STAR Team and Collaborators Figures generated by Yohei Shinozuka

