

<u>Continental Active Surface-forced Shallow cumulus</u> (CASS) - LES and E3SM Single column model tests Yunyan Zhang (zhang25@llnl.gov) and Stephen A. Klein



Why do we need CASS?

GCSS-ARM97 case (Brown et al, 2002) may not be representative of a typical land-surface-forced shallow convection. Based on 76 SGP active shallow cumulus golden days (Zhang and Klein 2013), a new composite case, CASS is built as a robust testbed for LES and single-column models to assess parameterizations' performance in simulating the diurnal cycle over land. Benefits of a composite case:

- Reduce initial condition uncertainty due to synoptic variability
- Capture major characteristics in large scale forcing
- Reduce cld sampling uncertainty by vertical profiling ra/lidar

LES and Single Column Model

Large Eddy Simulation details

•System of Atmospheric Modeling (SAM6.9)

(Khairoutdinov and Randall, 2003)

•Two microphysics packages: one-moment Bulk SAM default; Spectral Bin microphysics (Khain et al, 2004, Fan et al, 2009) •Subgrid scale TKE with 1.5 order closure

•Coupled RRTM, lw/sw radiation calculation every 60s

•28 km by 28 km domain, 1-s time step, 12-hr run from sunrise •50 m horizontal and 20 m vertical resolution. Stretching vertical grids above 6 km for radiation.

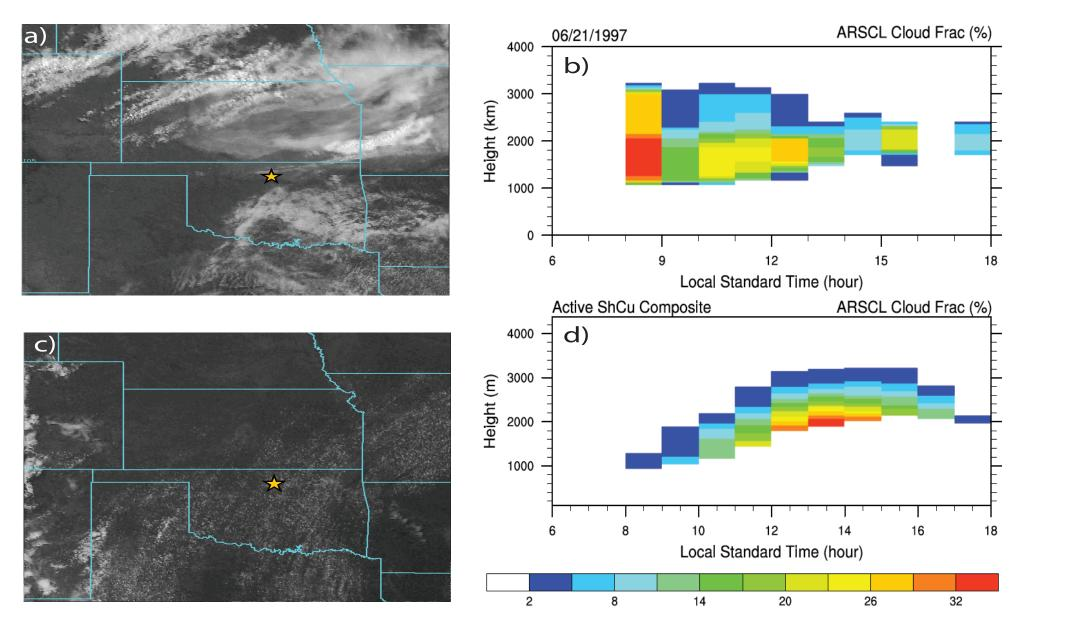
Summary

• CASS is a new composite test case typical of "land-surface" forced" fair-weather non-precipitating Shallow Cumulus

 CASS includes observation-constrained forcing datasets as well as observed cloud statistics and in-cloud vertical velocity data for model evaluation and diagnosis

• CASS will provide new perspectives in both LES and SCM of parameterization in comparison with observations

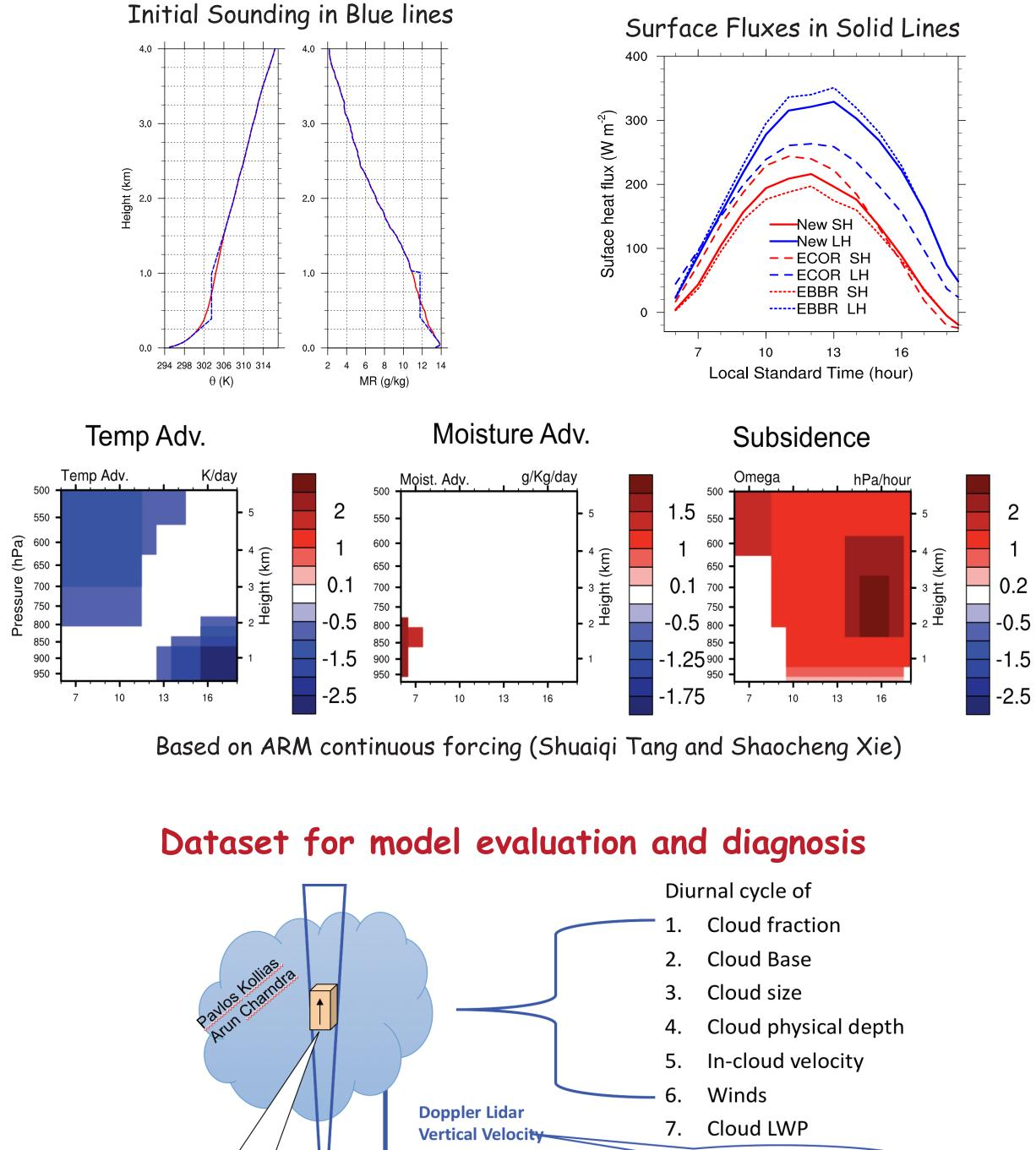
• CASS composite case LES results based on average forcing and initial condition well represent the average behavior of LES ensemble in which LES is run for each of the golden ShCu days. Preliminary tests of CASS show that compared with observation and LES, the E3SM single-column model produces a slower PBL development and a late onset, less but thicker clouds which requires further investigation.



Top left (a): reflectance by GOES-8 at 08:15 Local Standard Time (LST) on 6/21/1997 over ARM SGP site (b): Diurnal cycle of vertical cloud fraction (%) based on ARSCL. X-axis is the Local Time. (c): same image but for 2001/05/14 at 13:15 LST, one of the shallow cumulus days. (d): observed ARSCL cloud fraction for our new composite case.

What does CASS include?

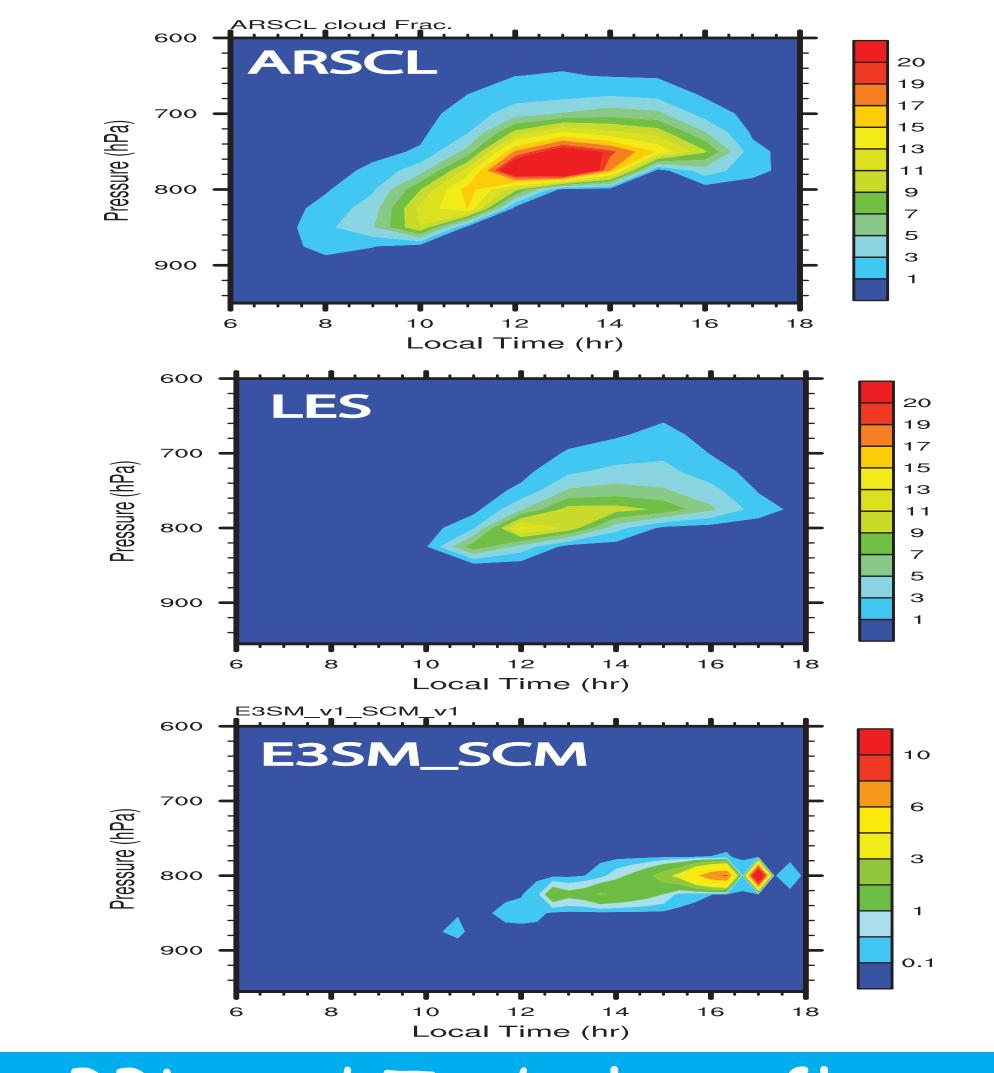
Forcing Dataset http://portal.nersc.gov/project/capt/CASS/



Single Column Model details

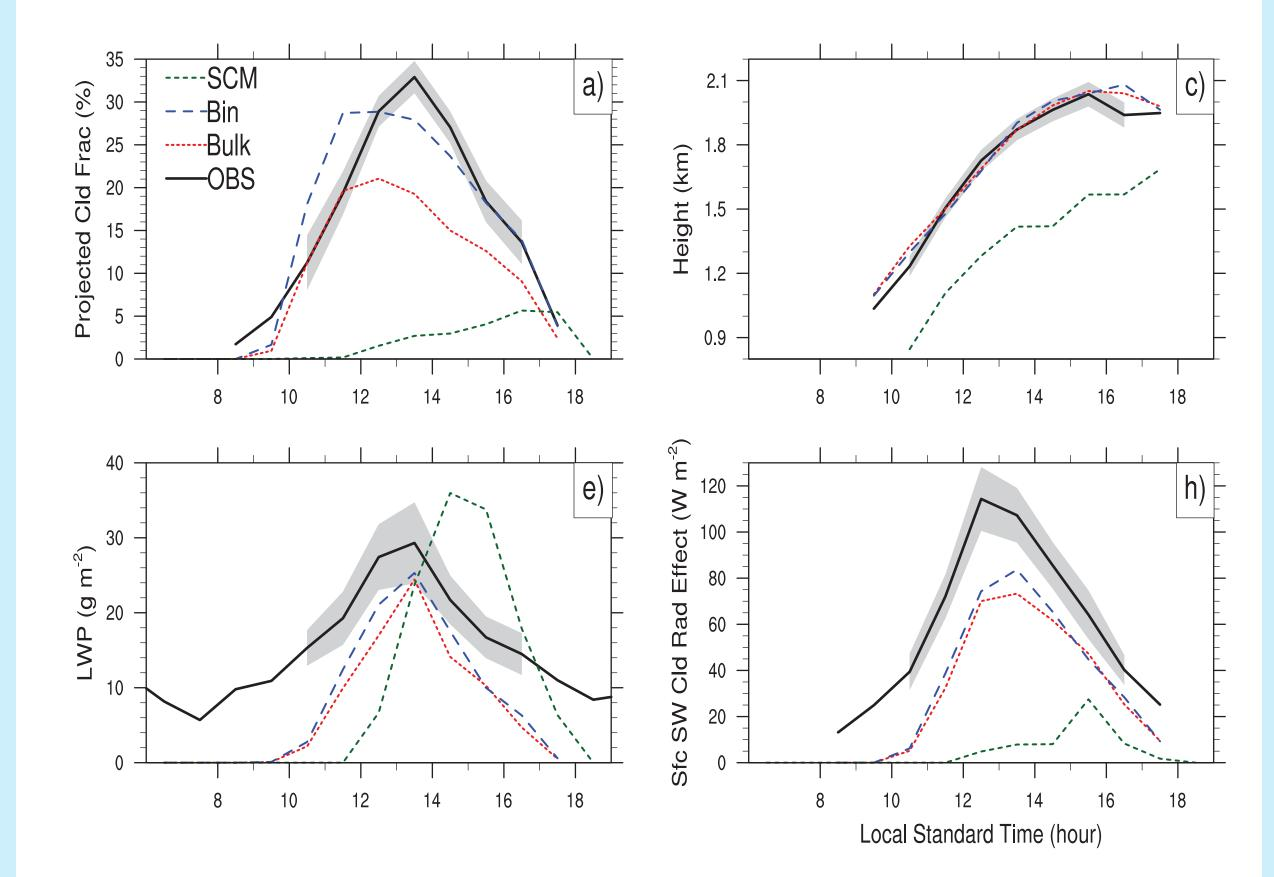
 Energy Exascale Earth System model (E3SM_v1_SCM_v1) •CLUBB for Shallow convection/PBL ·Zhang and Mcfarlane for Deep convection •MG2 for microphysics •20-minutes time step and 72 levels

Shallow Cumulus Cloud Fraction

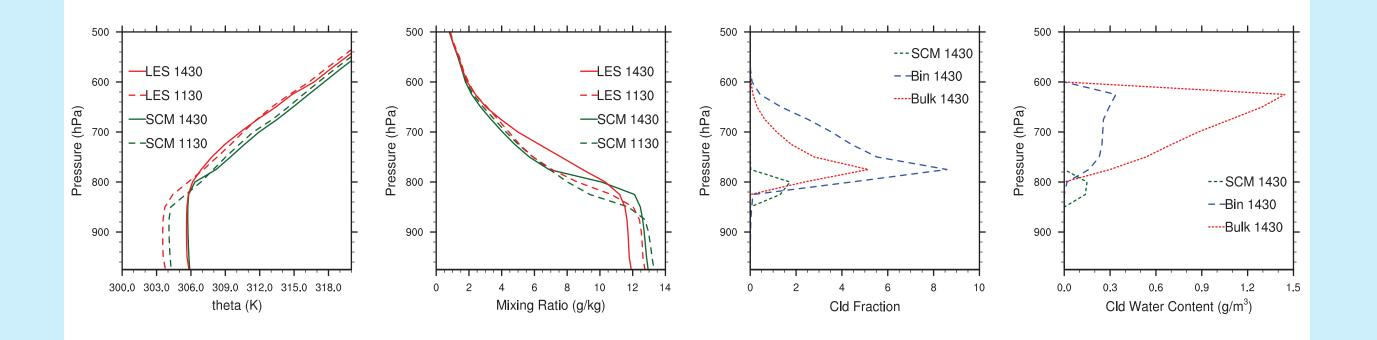


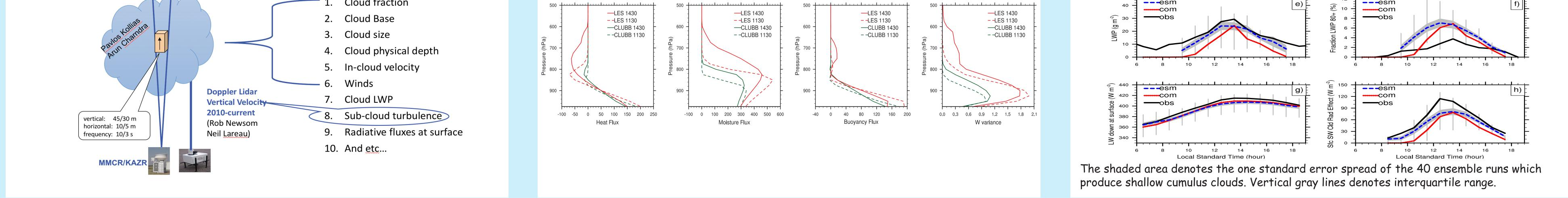
Reference: Zhang et al, 2017, Large-eddy simulation of shallow cumulus over land: A composite case based on ARM long-term observations at its Southern Great Plains site. JAS.

Daytime Evolution



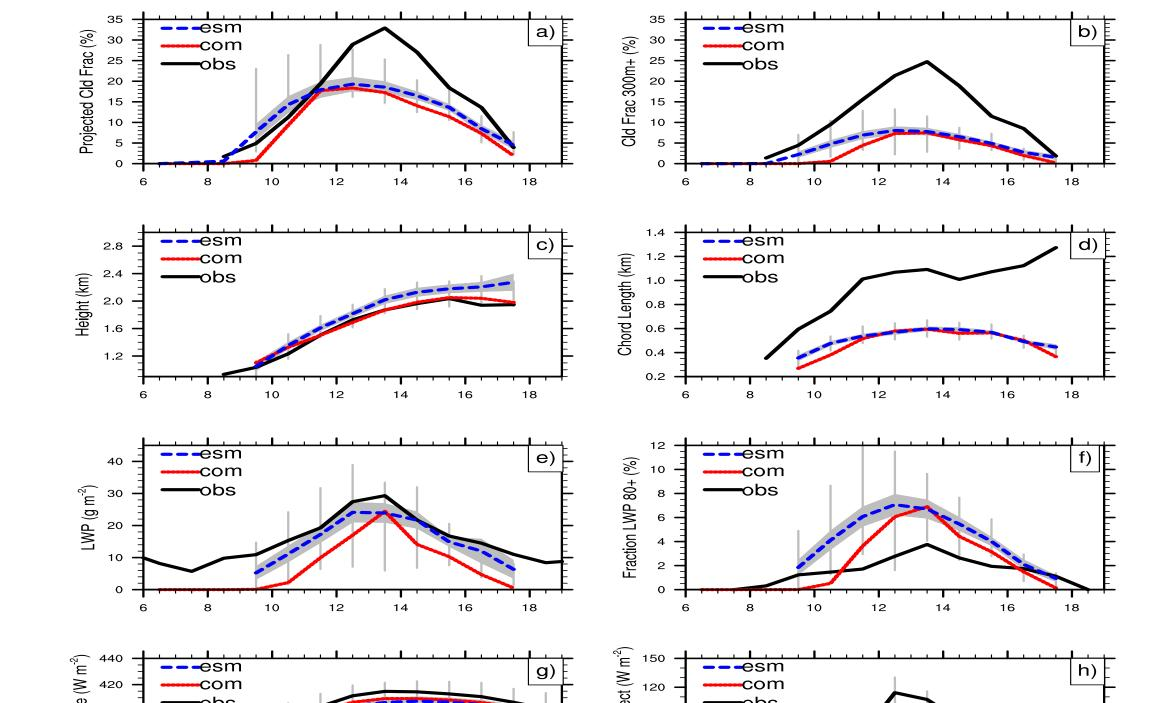






Comparison of daytime evolution of a) projected cloud fraction at surface, c) cloud base height, e) in-cloud liquid water path and h) downwelling shortwave cloud radiative effect at surface (clear sky minus whole sky)

Composite case vs. LES Ensemble



This work is supported by DOE's Office of Science Atmospheric Research program and uses data from DOE Atmospheric Research program and uses This work was supported performed under the auspices of the U.S. Department of Energy at Lawrence Livermore National Laboratory under contract DE-AC52-07NA27344. LLNL-POST-747814