

CACTI:

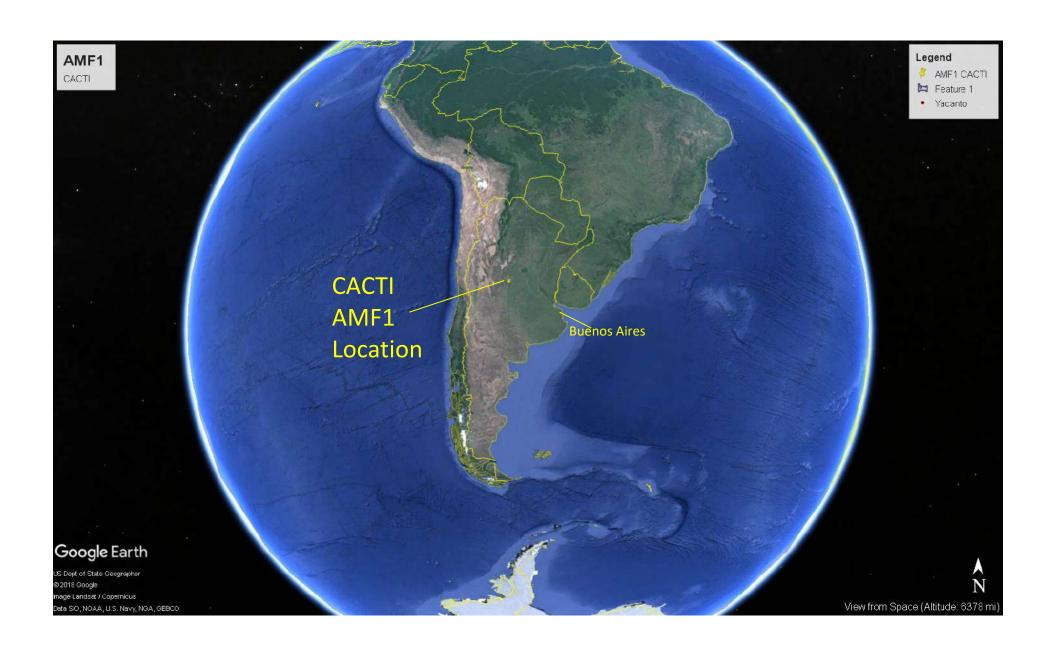
Cloud, Aerosol, & Complex Terrain Interactions

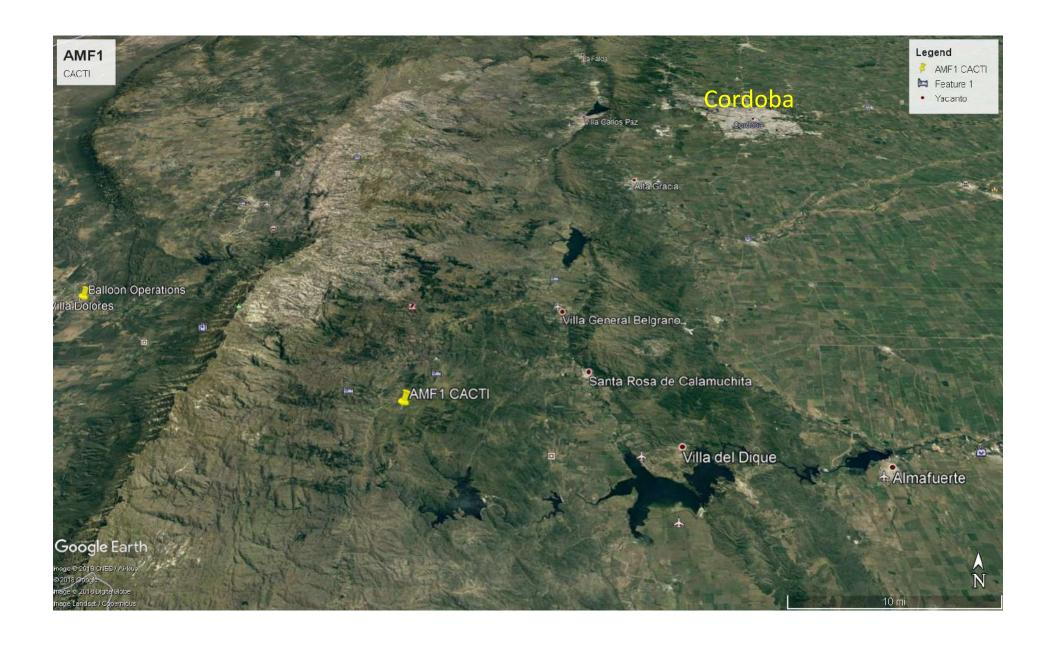
Project Update 2018 ARM/ASR Science Team Meeting

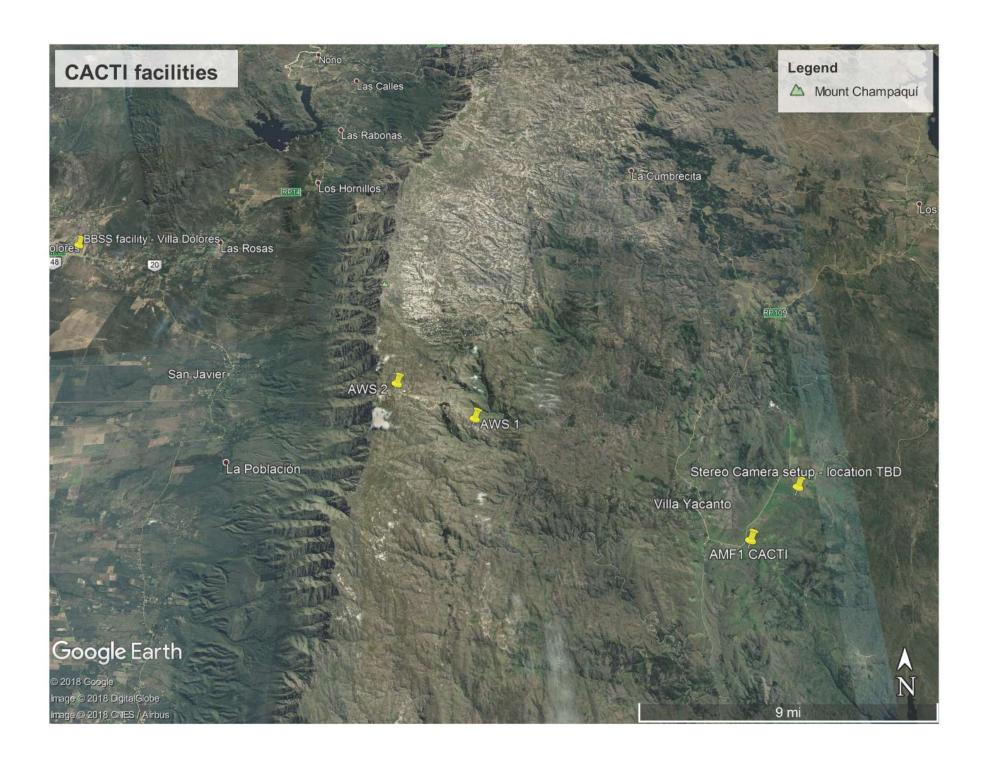
Field Instrument Deployments and Operations
Earth & Environmental Sciences Division
Los Alamos National Laboratory











AMF1 Site Panoramic









Automated Weather Station Location

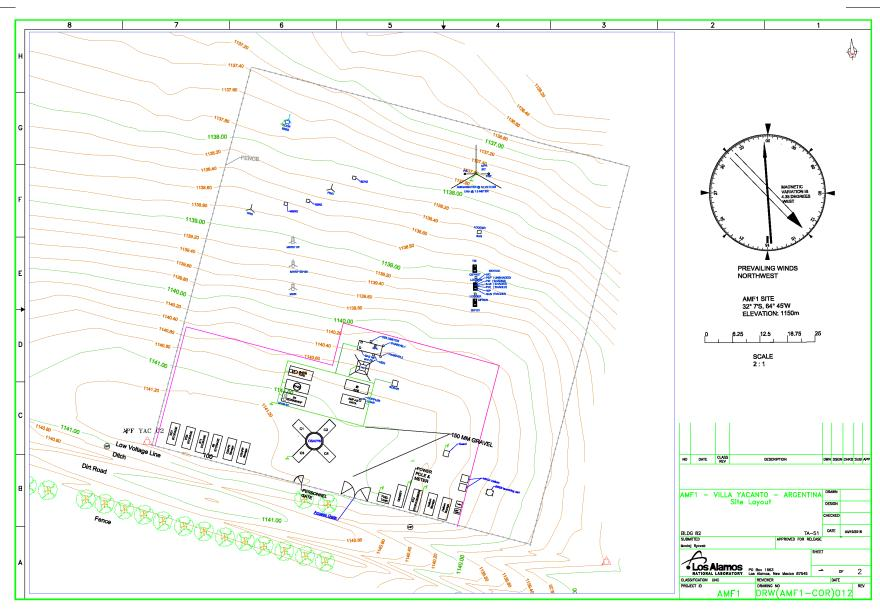






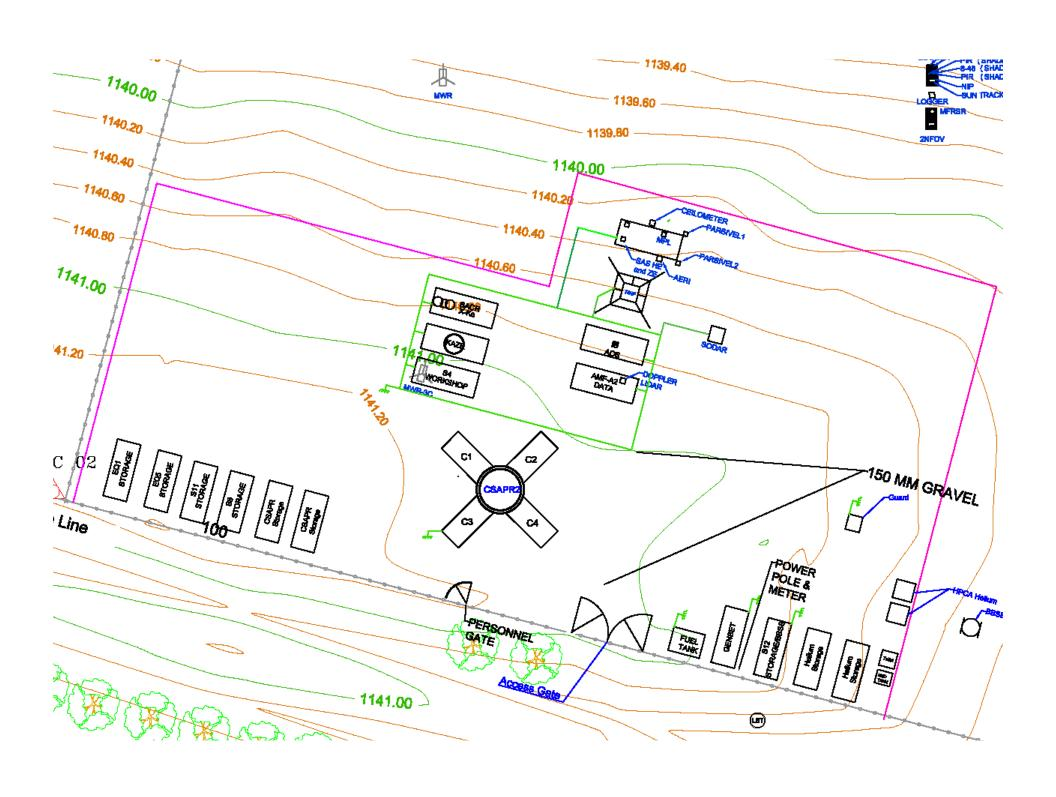














Project Schedule

April – May 2018: Facility preparation and beta test at LANL

- AOS Configuration at BNL
- CSAPR II preparation at SGP

1 June 2018: AMF1 transit to Argentina

July 2018: Site civil work and infrastructure development for AMF1 site.

August 2018: Installation and commissioning

3 – 28 September 2018: Data verification and instrument commissioning

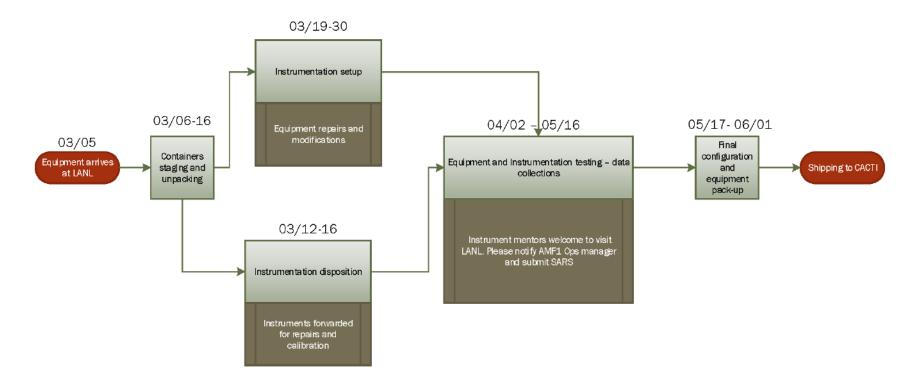
1 October 2018 – 30 April 2019: Campaign data collection period

1 May – 30 June 2019: Pack up and site remediation





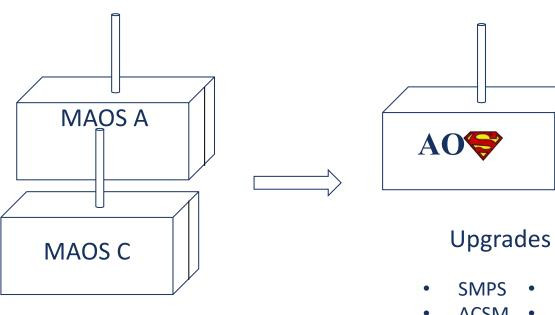
Beta Test Activities







AOS Work at BNL



- SMPS **APS**
- ACSM CCN200
- UHSAS f(RH)





C-band Scanning ARM Precipitation Radar CSAPR II







Activities

